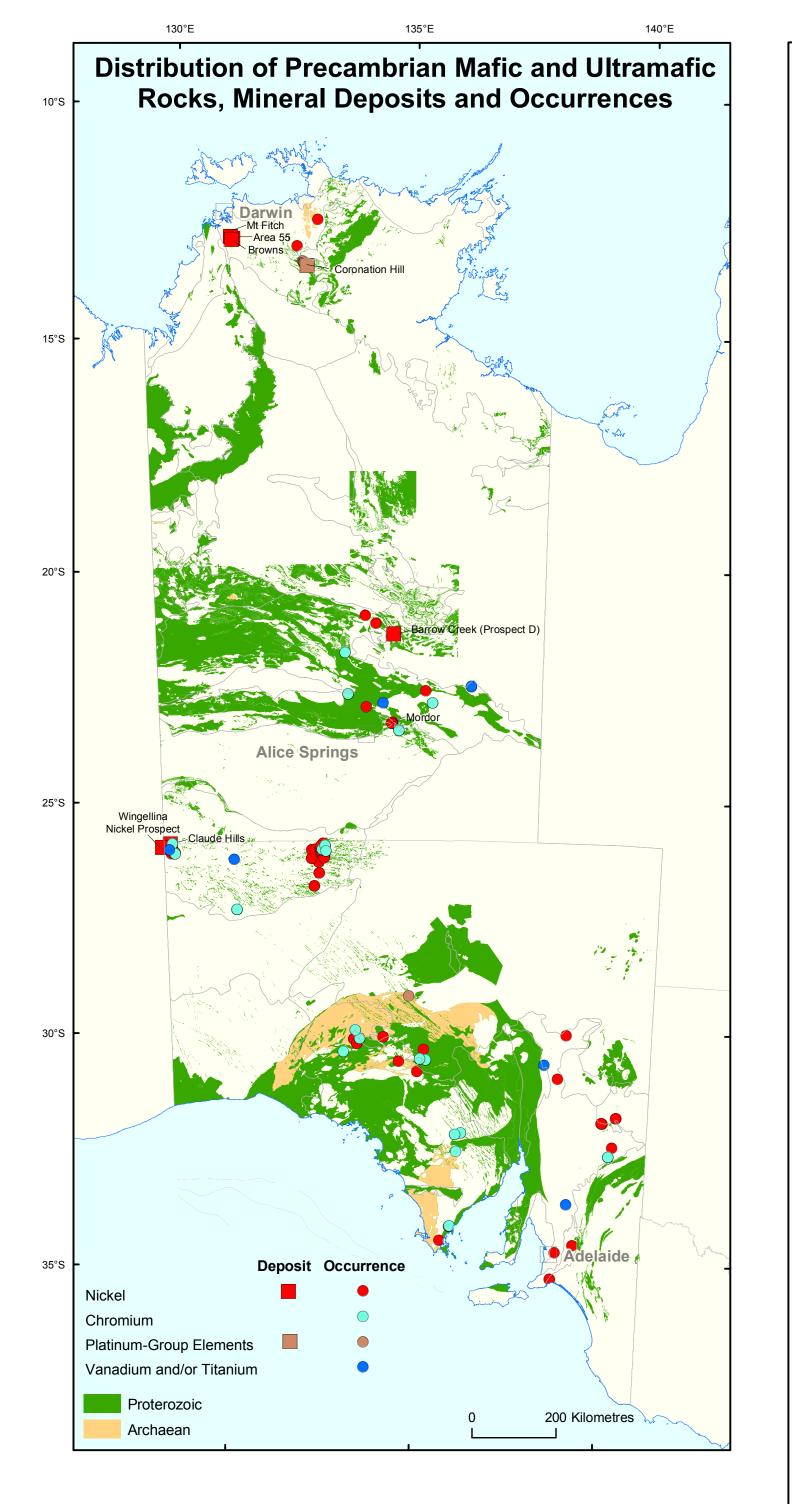
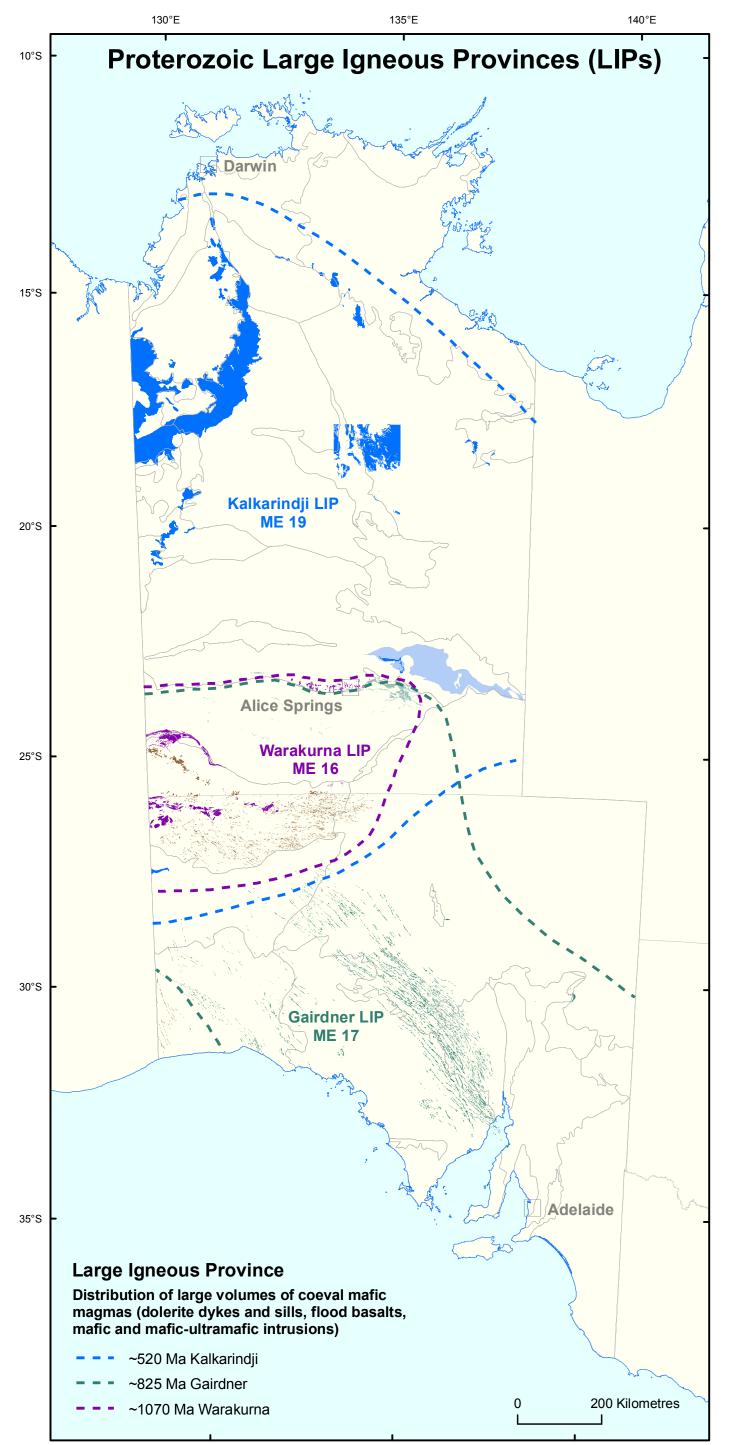
A SYNTHESIS OF AUSTRALIAN PROTEROZOIC MAFIC-ULTRAMAFIC MAGMATIC EVENTS Part 2: Northern Territory and South Australia





names are taken from dated examples 0 to 510 Ma (Kalkarindji Event) 75 Ma (Boucaut Event) **McArthu** Basin 25 Ma (Gairdner Event) 070 Ma (Warakurna Event) 130 Ma (Mordor Event) 20 Ma (Derim Derim Event) 1590 Ma (Curramulka Event) 640 to 1630 Ma (Andrew Young Event 55 Ma (Tarcoola Event) 85 Ma (Woman-in-White Event) 25 Ma (Oenpelli Event) 0 Ma (McGregor Event) 0 to 1770 Ma (Attutra Event) 20 to 1800 Ma (Mount Hay Event) 40 to 1820 Ma *(Edmirringee Event)* 50 Ma *(Mumbilla Event)* 60 Ma *(Wangi Event)* 20 Ma (Stag Creek Event) 460 Ma (Blackfellow Hill Event) dina Province Event with no defined extent (m (m Geological province boundary ---tives (McArthur Basin) are >1710 Ma and lli Dolerite cks (Pine Creek Orogen) **Officer Basin** ennant Region) ander Package (Aileron Province) and Tanami eron and Warumpi Provinces) norphic Complex (Aileron Province) ent ME 17: ~825 Ma Gairdner, Amata), not distinguished on map and all Polda Basin Undefine Craton) awler Craton) eted (by Primary Industries and Resources, South mplex – ME 16 Warakurna Event (Coompana e Fowler Domain region: ~1685 Ma Symons) Ma Tunkillia Suite, and possibly ~1590 Ma Hiltaba and ~1730 Ma mafic ± ultramafic intrusions 620 Ma St Peter Suite and ~1630 Ma Nuyts 400 Kilometres 200 300 100 wler Craton) LAMBERT CONFORMAL CONIC PROJECTION CENTRAL MERIDIAN 134°E, STANDARD PARALLELS 18°S AND 36°S GEOCENTRIC DATUM OF AUSTRALIA 1994

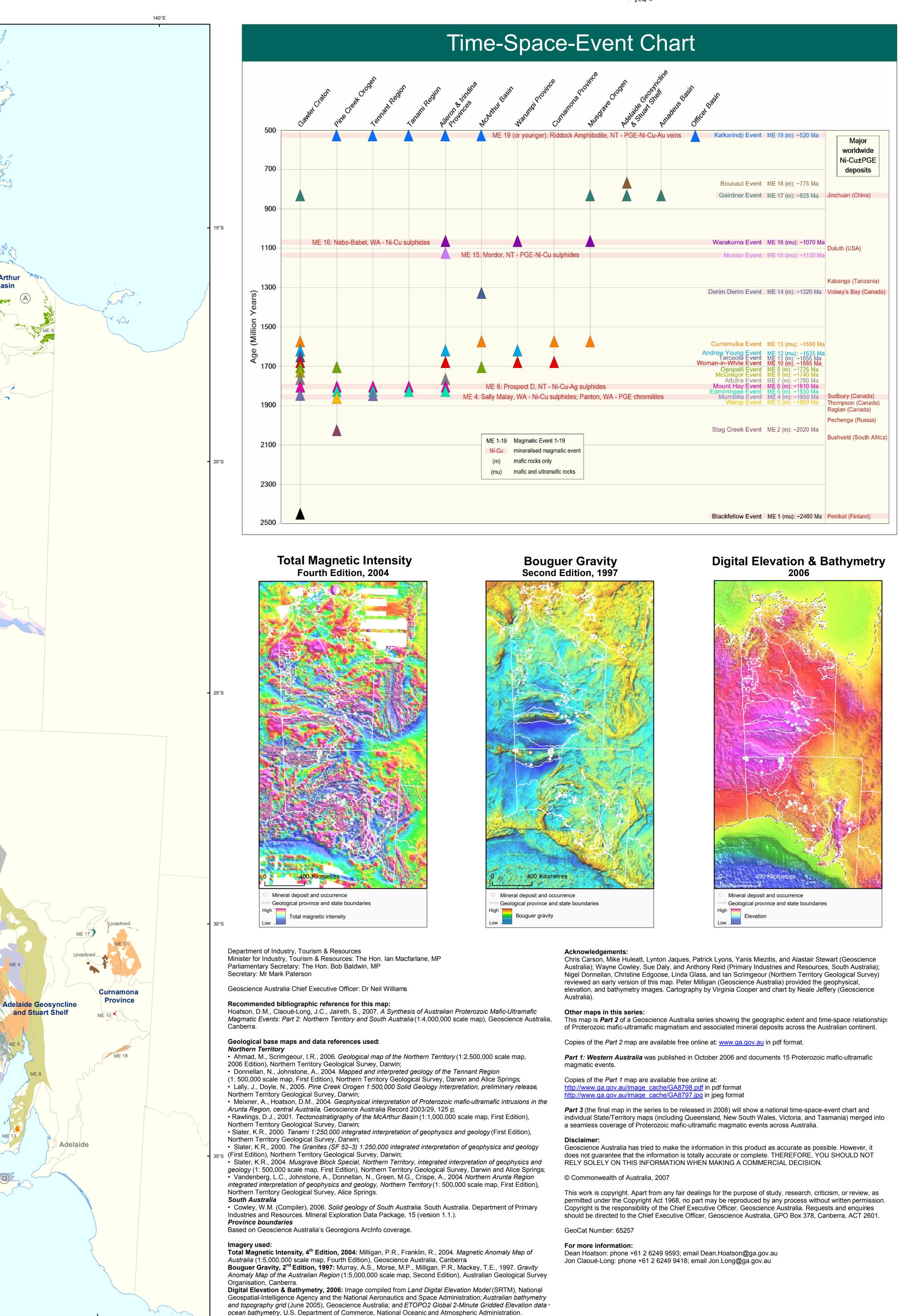
Major Magmatic Events Named 'Magmatic Events' are defined from the published ages of mafic and ultramafic rocks in each region and shown in the Time-Space-Event Chart (far right). Time-equivalent magmatism in different regions does not necessarily imply comagmatic or cogenetic magmatism. The informal even Dominantly mafic-ultramafic rock units are shown with bold colours on the map. Pale colours denote the presence of subordinate mafic-ultramafic magmatism of the same age within a regional rock package. Note that the presence of mafic and ultramafic rocks in some areas is interpreted only from geophysical data. Further occurrences of these rocks may exist under cover. The Early Cambrian Kalkarindji Event is included owing to the import ance of this large magmatic event. ME 1 **Map Comments** Numerous mafic and ultramafic units of this event and younger Phanerozoic ages (Irindina Province) South Australia Subordinate 1849 ± 4 Ma quartz gabbronorite intrusions in bimodal felsic-mafic ~1850 Ma Donington Suite (Gawler Craton)

Dominant	Subordinate	
		ME 19 (m): ~530
		ME 18 (m): ~775
		ME 17 (m): ~825
		ME 16 (mu): ~10
		ME 15 (mu): ~11
		ME 14 (m): ~132
		ME 13 (mu): ~15
		ME 12 (mu): ~16
		ME 11 (m): ~165
		ME 10 (m): ~168
		ME 9 (m): ~1725
		ME 8 (m): ~1740
		ME 7 (m): ~1790
		ME 6 (m): ~1820
		ME 5 (m): ~1840
		ME 4 (m): ~1850
		ME 3 (m): ~1860
		ME 2 (m): ~2020
		ME 1 (mu): ~246
		Undefined

	Location of map comment
	Local dated occurrence of Magmatic (e.g., from drillhole)
1-19	Magmatic Event 1-19
ı)	mafic rocks only
u)	mafic and ultramafic rocks
	Geological province boundary

Northern Territory
Oenpelli Event ME 9: ~1725 Ma Undated basalt horizons in Katherine River Group and correlativ tentatively assigned to ME 9 – coeval with 1723 ± 6 Ma Oenpell
Undefined Event younger than 1685 Ma Undated Murrenja Dolerite intrudes <1685 Ma sedimentary rock
C Mumbilla Event ME 4: ~1850 Ma Subordinate gabbro component to Tennant Creek granites (Ten
Edmirringee Event ME 5: ~1840 to 1820 Ma Subordinate metadolerite and metabasalt within widespread La Group (Tanami Region) sedimentary units
Undefined Event Undated Whistleduck and other E-trending dolerite dykes (Ailer
F Woman-in-White Event ME 10: ~1685 Ma Local 1689 ± 8 Ma N-trending dykes within Strangways Metamo
G Kalkarindji Event ME 19: ~530 to 510 Ma

Warakurna Event ME 16: ~1070 Ma and Gairdner Even wo ages of dolerite dykes with different orientations (Alcurra, G hown as Undefined Event (Musgrave Orogen)
Mount Hay Event ME 6: ~1820 to 1800 Ma 800 ± 4 Ma un-named mafic sill (Gawler Craton)
 Possible Attutra Event ME 7: ~1790 to 1770 Ma 764 ± 12 Ma anorthositic gabbro near Bill's Lookout (Gawler Compared Strength Strengt Strength Strength Strength Strength Strength Strength Strenge
Blackfellow Hill Event ME 1: ~2460 Ma 461 ± 5 Ma gabbronorite of the Blackfellow Hill Pyroxenite (Ga
Undefined Event leversely magnetised bodies under cover, tentantively interpret ustralia) as mafic-ultramafic intrusives equivalent to Giles Com lock)
Oenpelli Event ME 9: ~1725 Ma 727 ± 8 Ma gabbro near Colona (Gawler Craton)
Woman-In-White Event ME 10: ~1685 Ma ubordinate mafic rock components from different suites in the I sranite, Engenina Adamellite, time equivalents of ~1690–1670 I ute and Gawler Range Volcanics, ~1620 Ma St Peter Suite, an Gawler Craton)
Andrew Young Event ME 12: ~1640 to 1630 Ma subordinate mafic rock components in bimodal felsic-mafic ~162 folcanics – St Francis Granite (Gawler Craton)
Mount Hay Event ME 6: ~1820 to 1800 Ma 798 ± 8 Ma dolerite dykes of the Tournefort Dyke Swarm (Gaw
Mumbilla Event ME 4: ~1850 Ma





Australian Government

Geoscience Australia